# HHH DEIS Comments & Adjudication

## **Key Project Problems**

- Questionable need power not timely, not reliable or steady, no buyers.
- Project Siting, Description, Component Locations
- Lack of Alternatives all or nothing approach, rejected hybrid options
- Significant Impacts too close, too many turbines, harms too many people.
- Disproportionate impacts on people in Benton County.
- SEPA compliance ASC, Updated ASC, DEIS, & FEIS

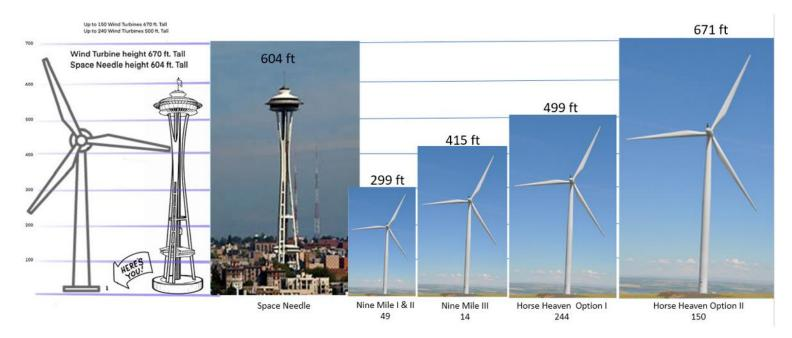
# **Significant Impacts**

- Visual Impacts & ADLS
- Wildlife Corridor & Habitat
- Cultural Resources
- Environmental & Economic Impacts, Dust, Real Estate, Tourism, Transportation ...

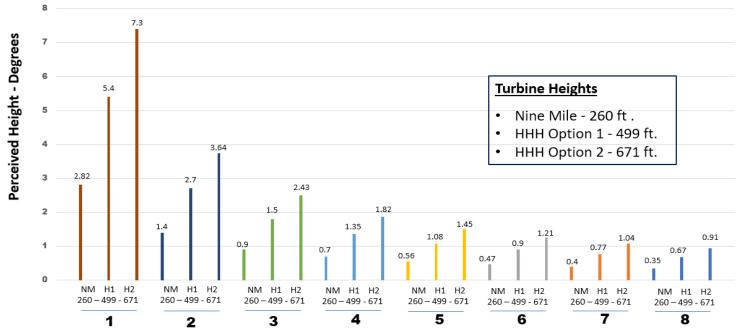
# Goal of Balancing in compliance with the RCW

- Viable Alternatives That Produce Real Benefits
- Eliminate & Relocate Turbines to Protect People & the Environment

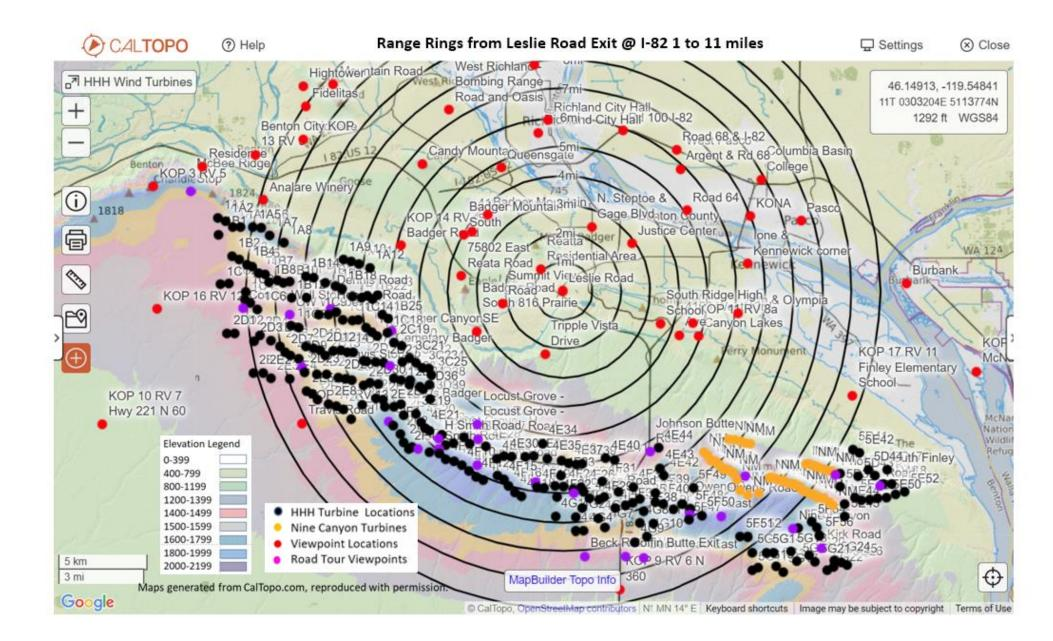
### Space Needle Wind Turbine Height Comparison



**Perceived Distance of Wind Turbines** 




**Turbine Viewing Distance in Miles** 

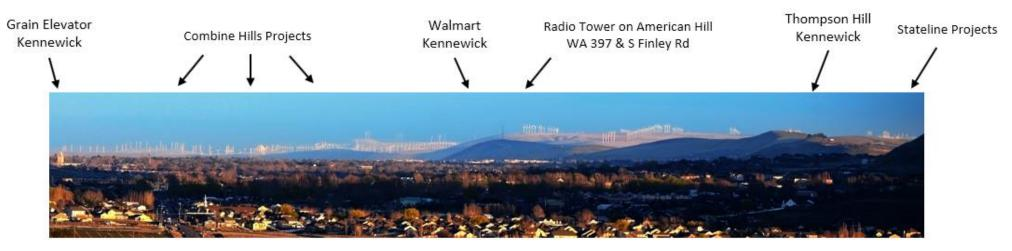


Issues in Common	CFE	YN	Benton County	WDFW	Benton PUD	TC CARES
Need/Purpose / Power Generation /Project Output/ Wind /Solar /BESS	Х				Х	Х
Lack of Alternatives Development/ Overall Renewable Plan	Х		Х		Х	х
Wildlife – Birds & Bats/Cumulative Impacts	х			Х		х
Wildlife & Habitat	х	х		х		Х
Wildlife - Townshend Ground Squirrel	Х			Х		
Engaging the Tribes	Х	Х				Х
Location/Proximity to Urban Area			Х			Х
Air Quality – Fugitive Dust			Х			Х
Transportation/Level of Service/Safety/Road Impacts/Route Limitations/Volume		Х	х			х
Ag Land Conversion – Cumulative Impacts			Х			
Mitigation Measures / Siting		Х	х		Х	Х
Visual Impacts /Aesthetics		Х	Х			Х
Adverse Impacts/Cumulative Impacts		Х	Х	Х		х
Historic & Cultural Resources / Vegetation/Wildlife/Recreation		х				Х
Procedural Issues	Need Cooperation	Need Cooperation	Need Cooperation	Need Cooperation	Need Cooperation	\$\$\$ Need Funding

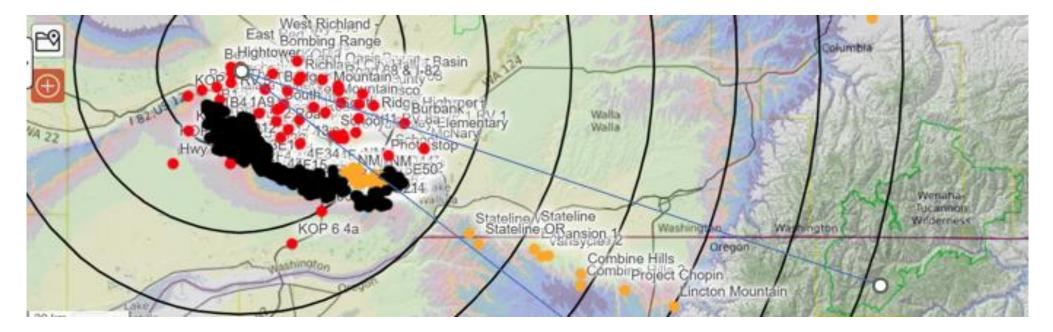
# ADLS – SHB 1173 – Dark skies can be safe skies

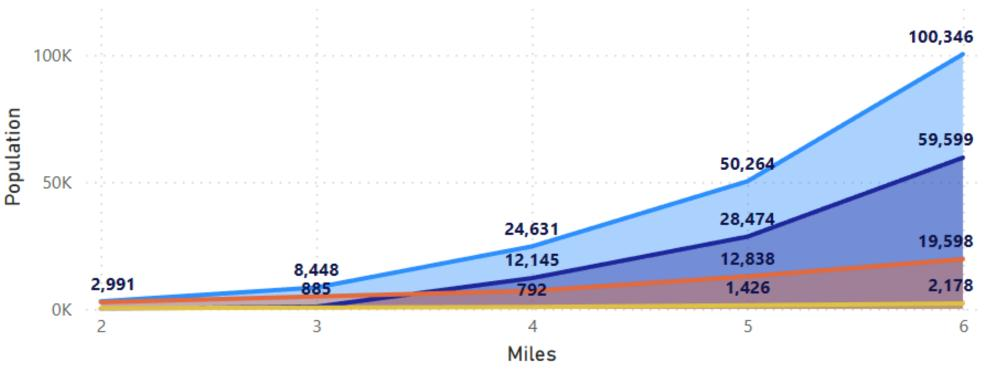
- December 6, 2022 TCC Proposal to Rep. April Connors & Rep. Mark Klicker.
- January 6, 2023 House Bill 1173 Prefiled for introduction.
- February 16, 2023 Hearing in the House Environmental & Energy Committee.
- February 27, 2023 House passed HB 1173 on a vote of 94 to 1.
- March 17, 2023 Hearing in the Senate Committee on Environment, Energy & Technology
- April 8, 2023, Senate passed SHB 1173 on a vote of 84 to 1.
- Awaiting Legislature release and Governor's action.





West Richland in Shadow

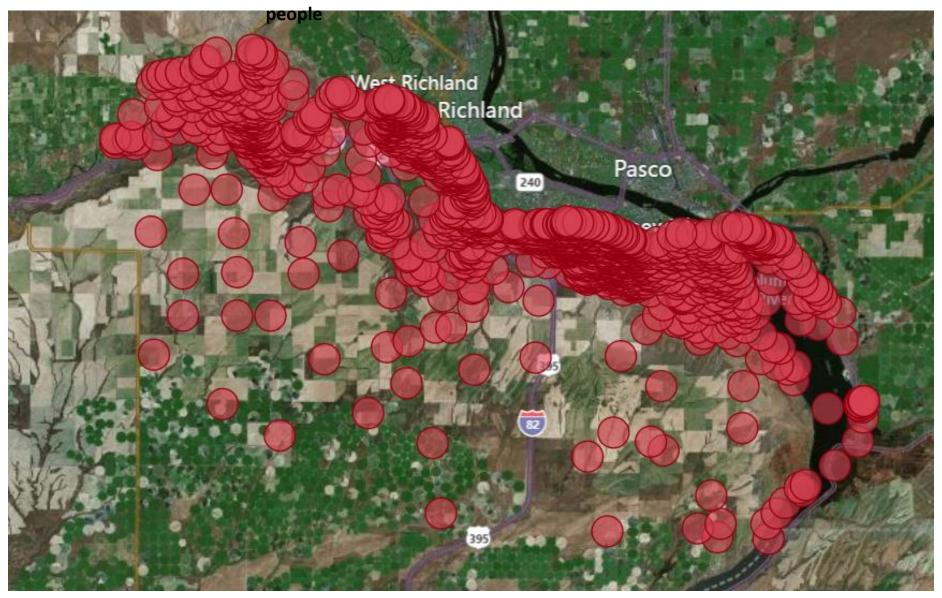




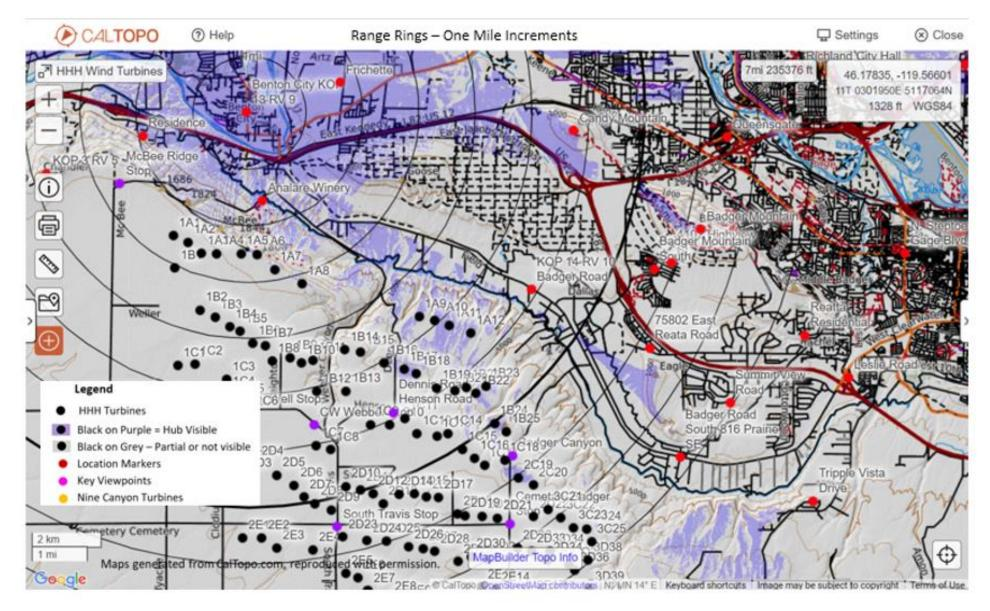
### Benton Wind Projects Impacts - 2020 Population 2 to 6 Miles. Compared to 9 Other Counties in (WA)

-Horse Heaven Population - Existing Projects Benton - Total All Other State Wind Projects - Avg All Other State Wind Projects

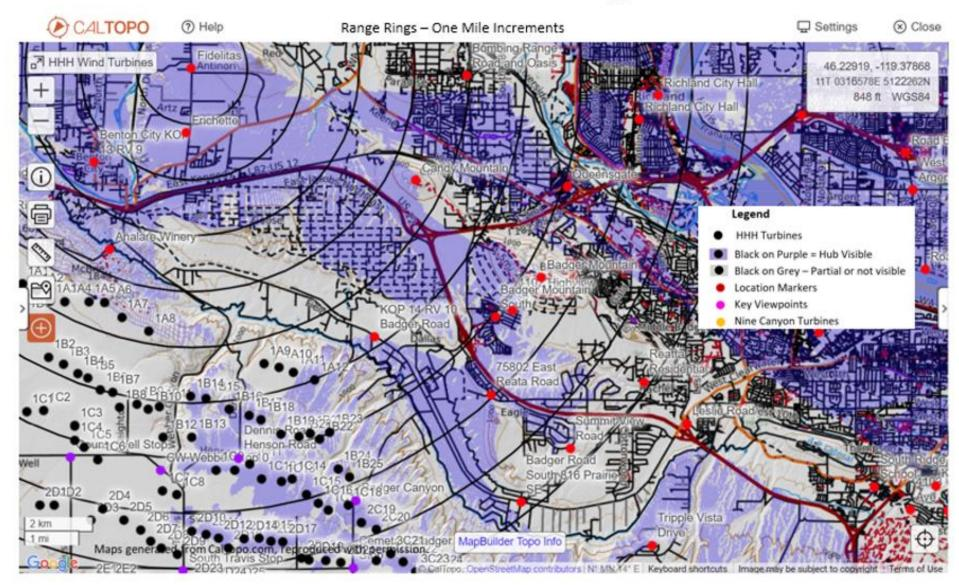
2020 Population USA Census Plots at 6 miles > 100,000



# Benton City Viewshed 499 ft hub height



## Fidelitas Viewshed 499 ft hub height



#### Range Rings - One Mile Increments CALTOPO (?) Help G Settings (X) Close Steptoeto HHH Wind Turbines 46.15914, -119.53935 11T 0303939E 5114863N +1314 ft WGS84 (B3 1B435 -Weller 802 East Reata Road 1B14 C1C2 1 B18 B13 6 RV 12 1C6/ell Legend Webbd Copl 0 County Well County We 101ir1C14 HHH Turbines 1 C18ger Canyon Black on Purple = Hub Visible D1D2 2D4 2D5 Black on Grey - Partial or not visible S2D192D122D1415D1 -0 2D6 Location Markers emet:3C21adger **Key Viewpoints** 22D19 th Travis Stop 3C2324 Nine Canyon Turbines D24022D262D 3C25 **Cemetery** Cemete 2E72E8E Locust Grove 2E11 Root Road Travis Road llards Locust Grove Road Bentley Road 4E30314E ₽ E374E39 2 km Maps generated from CalTopo.com, reproduced with permission. 1 mi MapBuilder Topo Info Reese Google © Call Terms of Use evboard shortcuts

# Badger Mountain Residences Viewshed 499 ft hub height

